128.16

128.16



Approval Condition:

This Plan Sanction is issued subject to the following conditions:

1. Sanction is accorded for the Residential Building at 2970, SIR M VISHWESHWARAIAH LAYOUT,1st BLOCK, BANGALORE, Bangalore

a).Consist of 1Stilt + 1Ground + 2 only. 2. Sanction is accorded for Residential use only. The use of the building shall not be deviated to any

3.29.16 area reserved for car parking shall not be converted for any other purpose. 4.Development charges towards increasing the capacity of water supply, sanitary and power main

has to be paid to BWSSB and BESCOM if any. 5. Necessary ducts for running telephone cables, cubicles at ground level for postal services & space

for dumping garbage within the premises shall be provided. 6. The applicant shall INSURE all workmen involved in the construction work against any accident

/ untoward incidents arising during the time of construction. 7. The applicant shall not stock any building materials / debris on footpath or on roads or on drains.

The debris shall be removed and transported to near by dumping yard. 8. The applicant shall maintain during construction such barricading as considered necessary to prevent dust, debris & other materials endangering the safety of people / structures etc. in

& around the site. 9. The applicant shall plant at least two trees in the premises.

having a minimum total capacity mentioned in the Bye-law 32(a).

10.Permission shall be obtained from forest department for cutting trees before the commencement

11.License and approved plans shall be posted in a conspicuous place of the licensed premises. The building license and the copies of sanctioned plans with specifications shall be mounted on a frame and displayed and they shall be made available during inspections.

12.If any owner / builder contravenes the provisions of Building Bye-laws and rules in force, the Architect / Engineer / Supervisor will be informed by the Authority in the first instance, warned in the second instance and cancel the registration if the same is repeated for the third time. 13. Technical personnel, applicant or owner as the case may be shall strictly adhere to the duties and responsibilities specified in Schedule - IV (Bye-law No. 3.6) under sub section IV-8 (e) to (k). 14. The building shall be constructed under the supervision of a registered structural engineer. 15.On completion of foundation or footings before erection of walls on the foundation and in the case of columnar structure before erecting the columns "COMMENCEMENT CERTIFICATE" shall be obtained. 16.Drinking water supplied by BWSSB should not be used for the construction activity of the building. 17. The applicant shall ensure that the Rain Water Harvesting Structures are provided & maintained in

18.If any owner / builder contravenes the provisions of Building Bye-laws and rules in force, the authority will inform the same to the concerned registered Architect / Engineers / Supervisor in the first instance, warn in the second instance and cancel the registration of the professional if the same is repeated for the third time.

good repair for storage of water for non potable purposes or recharge of ground water at all times

19. The Builder / Contractor / Professional responsible for supervision of work shall not shall not materially and structurally deviate the construction from the sanctioned plan, without previous approval of the authority. They shall explain to the owner s about the risk involved in contravention of the provisions of the Act, Rules, Bye-laws, Zoning Regulations, Standing Orders and Policy Orders of

20.In case of any false information, misrepresentation of facts, or pending court cases, the plan sanction is deemed cancelled.

Special Condition as per Labour Department of Government of Karnataka vide ADDENDUM (HosadaagiHoodike) Letter No. LD/95/LET/2013, dated: 01-04-2013:

Applicant / Builder / Owner / Contractor and the construction workers working in the construction site with the "Karnataka Building and Other Construction workers Welfare Board"should be strictly adhered to

2. The Applicant / Builder / Owner / Contractor should submit the Registration of establishment and list of construction workers engaged at the time of issue of Commencement Certificate. A copy of the same shall also be submitted to the concerned local Engineer in order to inspect the establishment and ensure the registration of establishment and workers working at construction site or work place. 3. The Applicant / Builder / Owner / Contractor shall also inform the changes if any of the list of

4.At any point of time No Applicant / Builder / Owner / Contractor shall engage a construction worker in his site or work place who is not registered with the "Karnataka Building and Other Construction workers Welfare Board".

1.Accommodation shall be provided for setting up of schools for imparting education to the children o f construction workers in the labour camps / construction sites.

2.List of children of workers shall be furnished by the builder / contractor to the Labour Department which is mandatory.

3. Employment of child labour in the construction activities strictly prohibited.

4. Obtaining NOC from the Labour Department before commencing the construction work is a must. 5.BBMP will not be responsible for any dispute that may arise in respect of property in question.

6.In case if the documents submitted in respect of property in question is found to be false or fabricated, the plan sanctioned stands cancelled automatically and legal action will be initiated.

The plans are approved in accordance with the acceptance for approval by the Assistant Director of town planning (RR NAGAR) on date:19/03/2020 vide lp number: BBMP/Ad.Com./RJH/2646/19-20 to terms and conditions laid down along with this building plan approval.

Validity of this approval is two years from the date of issue.

ASSISTANT DIRECTOR OF TOWN PLANNING (RR NAGAR)

BHRUHAT BENGALURU MAHANAGARA PALIKE



TOILET 1.20X2.5 BED ROOM 3.40X2.59

ROOM 2.20X2.85 FIRST FLOOR PLAN

TOILET 1.20X2.5 BED ROOM 3.40X2.59 D2 2.20X2.85 SECOND FLOOR PLAN

DETAILS OF RAIN WATER HARVESTING STRUCTURES

LIVING/KITCHEN

3.40X2.59

STUDY ROOM

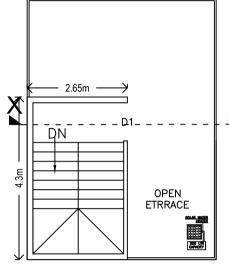
2.20X2.85

**GROUND FLOOR PLAN** 

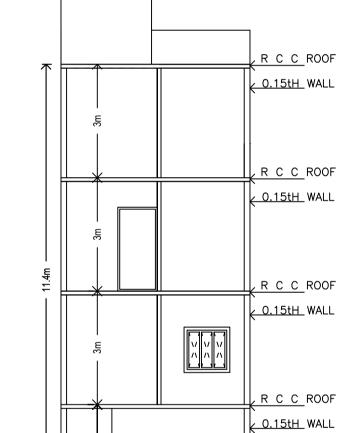
TOILET

h.20X2.5

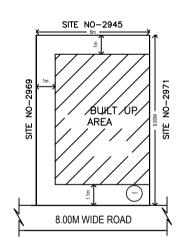
D2



TERRACE FLOOR PLAN



SECTION @ X-X



**SITE PLAN scale 1:200** 

WALL							
Block	:AA (BB	)					
Floor Name	Floor Gross Builtup		Total Built Up Area (Sq.mt.)	Deduction Sq.mt.)	Proposed FAR Area (Sq.mt.)		
		Cutout		StairCase	Parking	Resi.	
Terrace Floor	11.40	0.00	11.40	11.40	0.00	0.00	
Second Floor	34.50	7.08	27.42	0.00	0.00	27.42	
First Floor	34.50	7.08	27.42	0.00	0.00	27.42	Γ
Ground Floor	34.50	7.08	27.42	0.00	0.00	27.42	
Stilt Floor	34.50	0.00	34.50	0.00	29.16	0.00	

Block Name	Block Use	Block SubUse	Block Structure	Block Land Use Category
AA (BB)	Residential	Plotted Resi development	Bldg upto 11.5 mt. Ht.	R

**ELEVATION** 

8.00M WIDE ROAD

STILT FLOOR PLAN

Required Parking(Table 7a)

Block USE/SUBUSE Details

Block	Type	SubUse	Area	Ur	nits		Car	
Name	Турс	Subose	(Sq.mt.)	Reqd.	Prop.	Reqd./Unit	Reqd.	Prop.
AA (BB)	Residential	Plotted Resi development	50 - 225	1	-	1	1	-
	Total :		-	-	-	-	1	1

Parking Check (Table 7b)

Vehicle Type	Re	eqd.	Achieved		
	No.	Area (Sq.mt.)	No.	Area (Sq.mt.)	
Car	1	13.75	1	13.75	
Total Car	1	13.75	1	13.75	
TwoWheeler	-	13.75	0	0.00	
Other Parking	-	-	-	15.41	
Total		27.50		29.16	

FAR &Tenement Details

Block	No. of Same Bldg	Gross Built Up Area (Sq.mt.)	Deductions From Gross BUA(Area in Sq.mt.)	Total Built Up Area (Sq.mt.)	Deductions (Area in Sq.mt.)		Proposed FAR Area (Sq.mt.)		Tnmt (No.)
			Cutout		StairCase	Parking	Resi.		
AA (BB)	1	149.40	21.24	128.16	11.40	29.16	82.26	87.60	01
Grand Total:	1	149.40	21.24	128.16	11.40	29.16	82.26	87.60	1.00

## **Total FAR** Area (Sq.mt.) 0.00 27.42 27.42 27.42 5.34 11.40 29.16 82.26 149.40 87.60 21.24 128.16 Number of Same Blocks 149.40 21.24 128.16 11.40 29.16 82.26 87.60

SCHEDULE OF JOINERY:

BLOCK NAME	NAME	LENGTH	HEIGHT	NOS
AA (BB)	D2	0.76	2.10	03
AA (BB)	D1	0.90	2.10	05
AA (BB)	ED	1.06	2.10	01

SCHEDULE OF JOINERY:

BLOCK NAME	NAME	LENGTH	HEIGHT	NOS
AA (BB)	V	1.00	2.00	03
AA (BB)	W	1.50	2.10	06
AA (BB)	W	2.46	2.10	03

UnitBUA Table for Block :AA (BB)

FLOOR	Name	UnitBUA Type	UnitBUA Area	Carpet Area	No. of Rooms	No. of Tenement
GROUND FLOOR PLAN	SPLIT 1	FLAT	61.94	61.94	3	1
FIRST FLOOR PLAN	SPLIT 1	FLAT	0.00	0.00	3	0
SECOND FLOOR PLAN	SPLIT 1	FLAT	0.00	0.00	3	0
Total:	-	-	61.94	61.94	9	1

EXISTING (To be demolished) VERSION NO.: 1.0.11 AREA STATEMENT (BBMP) VERSION DATE: 01/11/2018 PROJECT DETAIL: Authority: BBMP Plot Use: Residential Inward No: Plot SubUse: Plotted Resi development BBMP/Ad.Com./RJH/2646/19-20 Application Type: Suvarna Parvangi Land Use Zone: Residential (Main) Proposal Type: Building Permission Plot/Sub Plot No.: 2970 Nature of Sanction: New Khata No. (As per Khata Extract): 2970 Locality / Street of the property: SIR M VISHWESHWARAIAH LAYOUT,1st Location: Ring-III BLOCK, BANGALORE Building Line Specified as per Z.R: NA Zone: Rajarajeshwarinagar Ward: Ward-159 Planning District: 301-Kengeri AREA DETAILS: SQ.MT. AREA OF PLOT (Minimum) 54.00 NET AREA OF PLOT (A-Deductions) 54.00 **COVERAGE CHECK** Permissible Coverage area (75.00 %) 40.50 Proposed Coverage Area (63.89 %) 34.50 Achieved Net coverage area ( 63.89 % ) 34.50 Balance coverage area left (11.11 %) 6.00 FAR CHECK Permissible F.A.R. as per zoning regulation 2015 (1.75) 94.50 Additional F.A.R within Ring I and II (for amalgamated plot -) 0.00 Allowable TDR Area (60% of Perm.FAR ) 0.00 Premium FAR for Plot within Impact Zone ( - ) 0.00 Total Perm. FAR area (1.75) 94.50 Residential FAR (93.90%) 82.26 Proposed FAR Area 87.60 Achieved Net FAR Area (1.62) 87.60 Balance FAR Area (0.13) 6.90

**COLOR INDEX** PLOT BOUNDARY

ABUTTING ROAD

EXISTING (To be retained)

PROPOSED WORK (COVERAGE AREA)

Approval Date: 03/19/2020 3:25:26 PM

Proposed BuiltUp Area

Achieved BuiltUp Area

## Payment Details

BUILT UP AREA CHECK

Sr No.	Challan	Receipt	Amount (INR)	Payment Mode	Transaction	Payment Date	Remark
SI NO.	Number	Number	Amount (IIVIX)	r ayment wode	Number	Payment Date 03/13/2020 12:20:57 PM Remark	Remark
1	BBMP/45897/CH/19-20	BBMP/45897/CH/19-20	577	Online	10018087269	03/13/2020	
ı	DDIVIP/43097/CH/19-20	DDIVIP/43097/CH/19-20	377	Online	10010001209	69 03/13/2020 12:20:57 PM	-
	No.	Head			Amount (INR)	Remark	
	1	Sc	Scrutiny Fee			-	

OWNER / GPA HOLDER'S SIGNATURE

OWNER'S ADDRESS WITH ID NUMBER & CONTACT NUMBER: Sri.KESHAV N.NAIK. NO-2970,SIR M VISHWESHWARAIAH LAYOUT,1st BLOCK,

BANGALORE



ARCHITECT/ENGINEER /SUPERVISOR 'S SIGNATURE MALLU MADHUSUDHAN REDDY #2, LEVEL 2, SB COMPLEX, NEXT TO IYER SCUOOL LIMIT MAIN ROAD, MATHIKERE. BCC/BL-3.6/E-4003/2014-15

PROJECT TITLE:

THE PLAN OF THE PROPOSED RESIDENTIAL BUILDING ATSITE NO-2970, SIR M VISHWESHWARAIAH LAYOUT,1st BLOCK,BANGALORE ,WARD NO- 159.

1495386854-10-03-2020 DRAWING TITLE: 12-01-47\$\_\$KESHAV

N NAIK 20X30 SGFS

SHEET NO: